

Map of Bad Luck Ponds (NYSA_B1405-96_04)



Map Showing the Western Boundary Line of Totten and Crossfield's Purchase (NYSA_B1405-96_2B01)



Map of the Border between Totten and Crossfield's Purchase, and Macomb's Purchase (NYSA_B1405-96_2B02)



Map of the Border between Totten and Crossfield's Purchase, and Macomb's Purchase, including Burnt Lake and Salmon




Map of the North West Corner of Totten and Crossfield (NYSA_B1405-96_5B)



Map of Brown's Tract (NYSA_B1405-96_6B)



Map of Forest Port (NYSA_B1405-96_7A)



Map of Long Pond (NYSA_B1405-96_11B)



Map of Bell Hill and Various Hills and Mountains in the Adirondacks (NYSA_B1405-96_30B)



Map of Timber Lands near Totten and Crossfield's Purchase and Brown's Tract (NYSA_B1405-96_71A)



Map of Timber Lands between Totten and Crossfield's Purchase and Brown's Tract (NYSA_B1405-96_71B)



Map of Timber Lands around the Oswegatchie River (NYSA_B1405-96_71C)



Map of Timber Lands on Totten and Crossfield Purchase and Brown's Tract (NYSA_B1405-96_71D)



Map of Timber Lands around Watson's Corner (NYSA_B1405-96_71E)



Map of Timber Lands around the Township of Burnt Hill (NYSA_B1405-96_71F)



Map of Timber Lands in part of St. Lawrence County (NYSA_B1405-96_71G)



Map of Lake Placid (NYSA_B1405-96_90A)



Map of Township No. 9 of the Old Military Tract in the County of Franklin (NYSA_B1405-96_98A)



Map Exhibiting the Relative Position of the Veins of Iron Ore in and Adjoining the Village of McIntyre (NYSA_B1405-96_102A)




Map of Watson, Chassinus, and Brown's Tract (NYSA_B1405-96_104A1)



Map of Independence River and Chase Lake (NYSA_B1405-96_104A2)



Map of Black Creek (NYSA_B1405-96_104A4.tif)



Map showing marshland, trees, and elevation, with numbered points 40-63 along an unnamed river (NYSA_B1405-96_107A1)



Map showing marshland and trees, with numbered points along an unnamed river, and the trail to Burnham (NYSA_B1405-96_107A2.tif)



Map of Oak and Pine Mountain near the confluence of the Lake Pleasant and North branches of the Sacandaga River (NYSA_B1405-96_107A3)



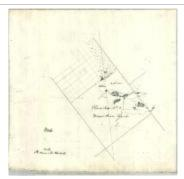
Map of Township 9 and 10 Totten & Crossfield Purchase, Hamilton County, NY (NYSA_B1405-96_107A4)



Map of Township Number 10 (NYSA_B1405-96_107A5)



Map of Dunning Mountain (NYSA_B1405-96_107A6)



Map of Township Number 8 and Moose River Tract (NYSA_B1405-96_109A)



Map of Eastern Coast of Lake Placid (NYSA_B1405-96_118A01)



Map of a Portion of the West Branch of the Ausable River (NYSA_B1405-96_118A15)



Map of the Western Branch of the Ausable River (NYSA_B1405-96_118AE)



Map of the West Branch of the Ausable River (NYSA_B1405-96_118AF)



Map of the New York Wilderness (NYSA_B1405-96_119A)



Map of the New York Wilderness (Damaged) (NYSA_B1405-96_119B)



Map of Nobleborough and Arthurborough (NYSA_B1405-96_126)



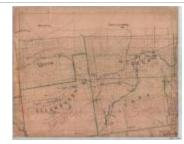
Map of Mountains in Saratoga County (NYSA_B1405-96_142A)



Map Showing the Location of Edmond's Ponds, Now Cascade Lakes (NYSA_B1405-96_148)



Map of North Eastern New York near Lake Champlain (NYSA_B1405-96_150A02)



Map of the Towns of Clinton, Altona, Ellensburgh and Moders, Located in Clinton County (NYSA_B1405-96_150A03)



Map of the Towns of Plattsburgh, Beekmantown, Schuyler Falls, Peru and Au Sable (NYSA_B1405-96_150A04)



Map of the Towns of Plattsburgh, Beekmantown, Schuyler Falls, Peru and Au Sable, Ellenburg, Bellmont, Franklin, Black Brook, Saranac and Dannemora (NYSA_B1405-96_150A05)



Map of the Towns of Chesterfield, Lewis, Wilsburough and Essex (NYSA_B1405-96_150A06)



Map of the Towns of Au Sable, Franklin, Black Brook, Chesterfield, Lewis, Jay, Wilmington, Keene, North Elba, and St. Armand (NYSA_B1405-96_150A07)



Map of Bayard's or Freemason's Patent (NYSA_B1405-96_223)



Map of the Inlet of Lake Champlain and Part of Lake George (NYSA_B1405-96_252)



Map of a Part of Hyde Township (NYSA_B1405-96_423)



Map of Northern New York Including the Adirondack Region (NYSA_B1405-96_424)